

2023 NY GeoCon, Albany, NY

ArcGIS Experience Builder: Introduction

Mark Scott, Senior Solution Engineer, Esri Local Government Team, <u>mscott@esri.com</u>



What Is ArcGIS Experience Builder?

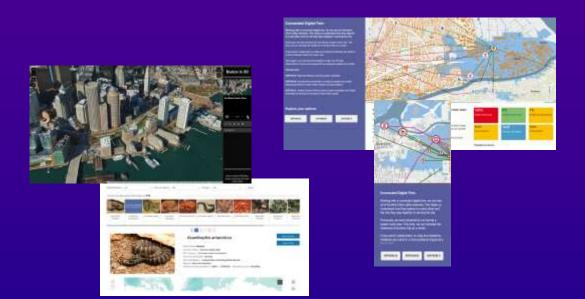
Create web apps you envision

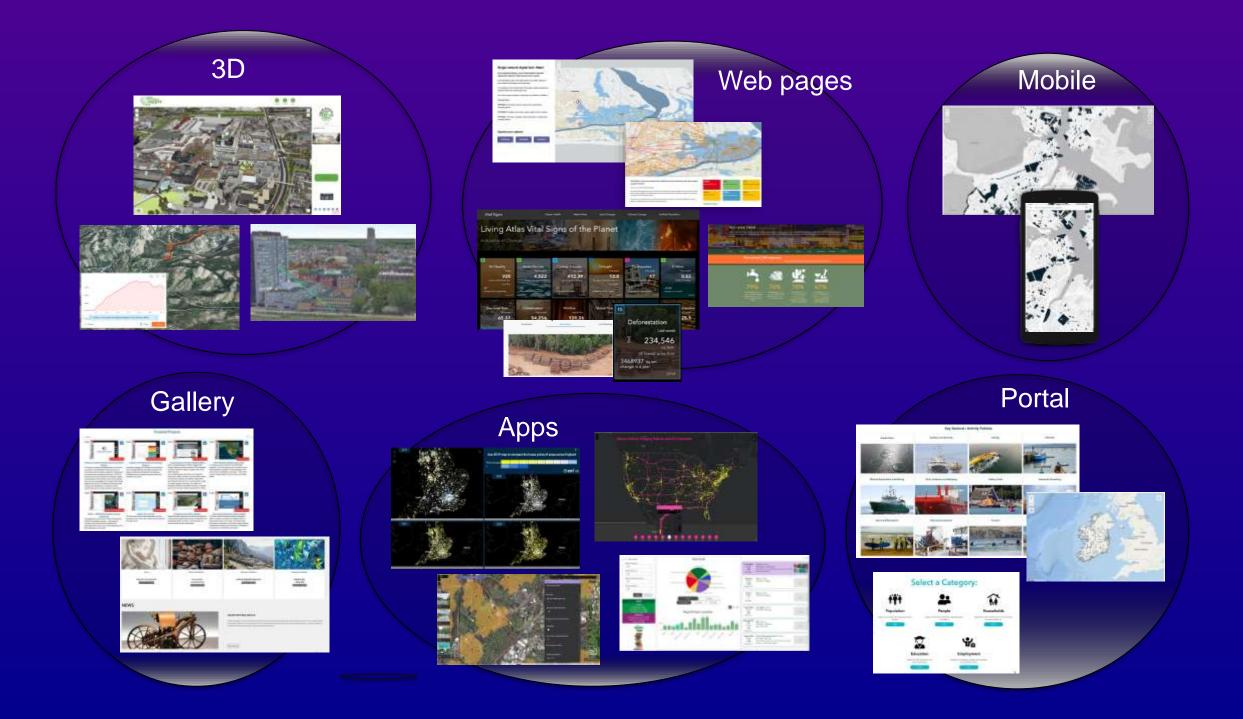
- Design and build web apps and pages
 - Explore design decisions with templates
 - Access ready-to-use widgets
 - Build custom tools
- Data driven
- Modern interface

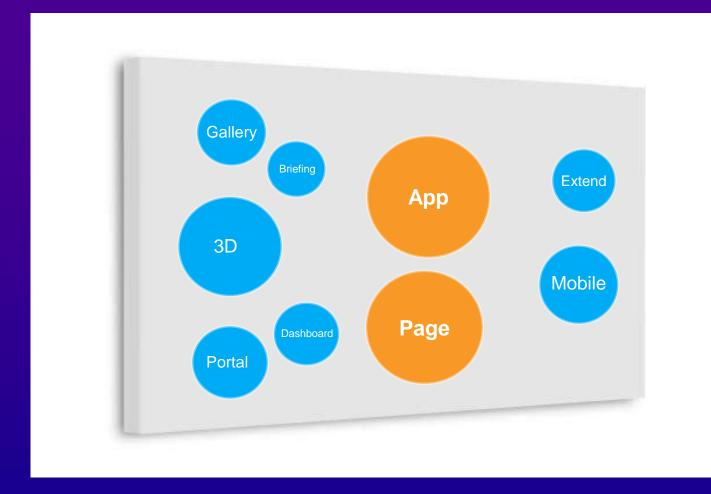


ArcGIS Experience Builder Key Features

- Flexible design
- Mobile optimization
- Interconnection between widgets
- 2D and 3D in one app
- Integration with other ArcGIS apps
- Extensibility







Canvas

ArcGIS Experience Builder Offering

In ArcGIS Online and ArcGIS Enterprise
ArcGIS Online URL: <u>https://experience.arcgis.com/</u>

ArcGIS Online ArcGIS Enterprise

• Developer Edition

- Download and install locally



ArcGIS Experience Builder Licensing

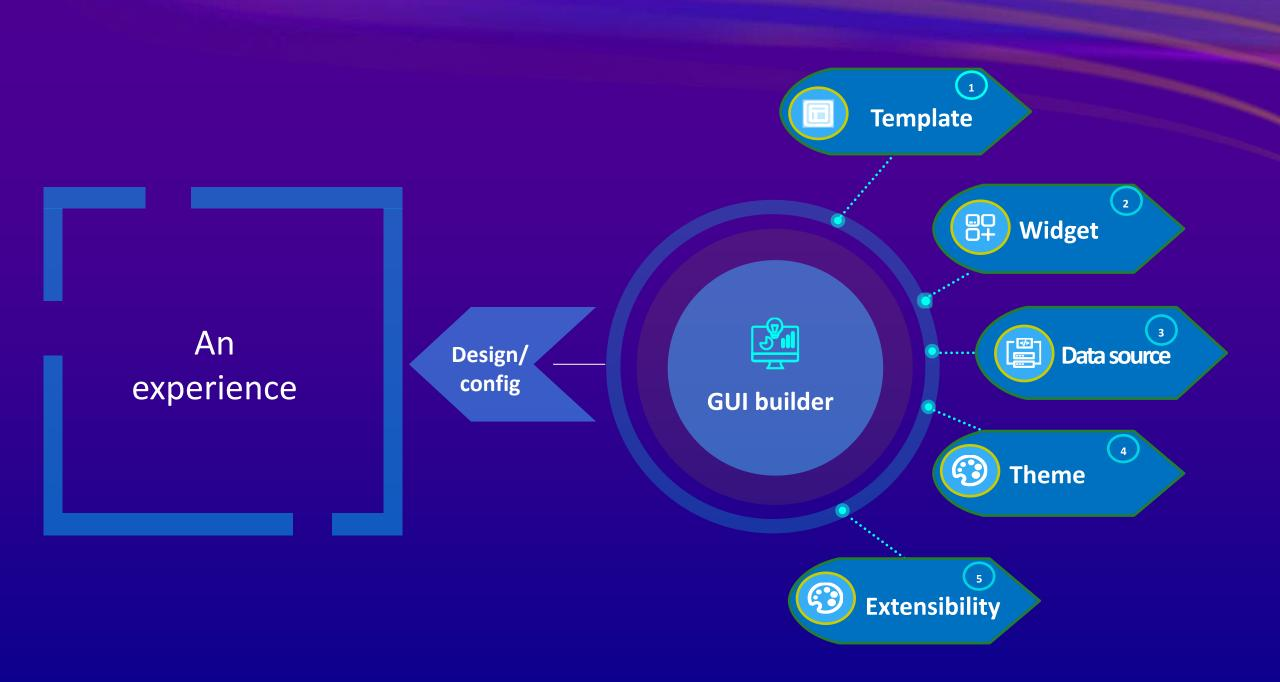
Essential Apps Bundle

- Must have a Creator or GIS Professional user type to create experiences

ArcGIS Developer subscription

- For developers who are not part of an ArcGIS organization to use Developer Edition





Template Building block

Default Templates

• Fullscreen

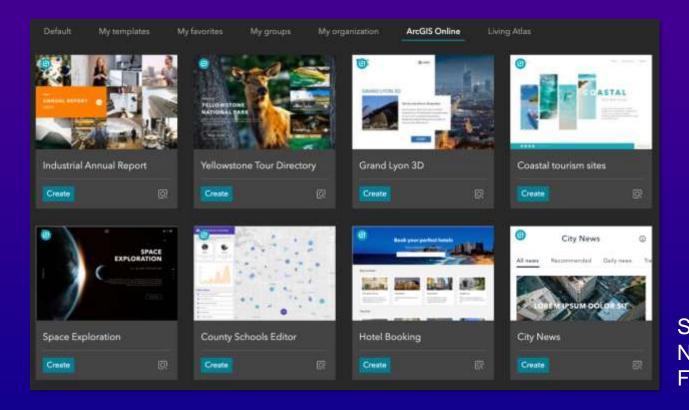
Scrolling

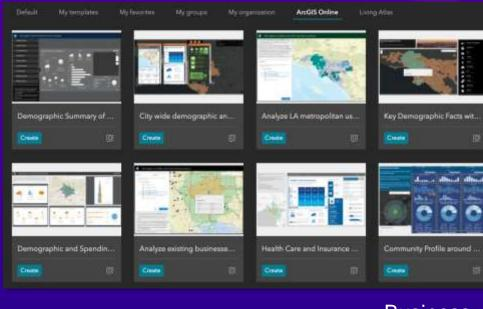
• Grid

All Blank	Web AppBuilder classic	Map centric	Dashboard	Web page	Website
Blank fullscreen	Blank ç	rid	Bla	ank scrolling	
Create	Q Create		Q	reate	ହ

Public Templates

Available in ArcGIS Online





Business Analyst Templates

Showcase New Features



Types of Widgets

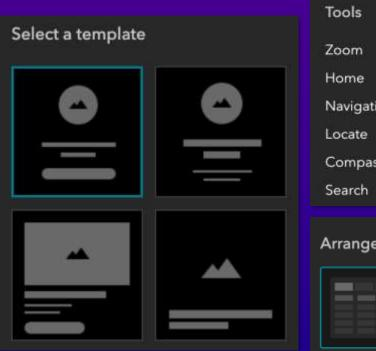
- Map centric
- Data centric
- Page elements
- Menu and toolbars
- Layout
- Section





Widget Content

- Data sources
- Options
- Tools
- Modes
- Templates

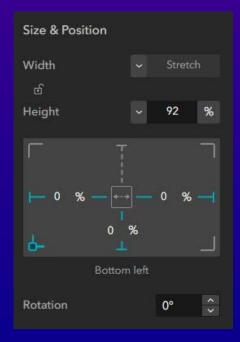




Arrangement style

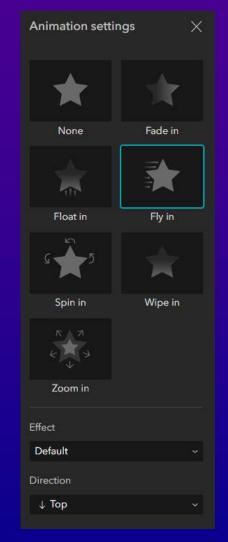
Widget Style

Size & Position



& Box s	sha	do	W
Background			00
Fill			
Image	E	Browse	
Position	Fill		
Border			000
	• ~	0	рх
Border radius			
0			рх
Box shadow			0 0 0 0
Offset X		0	рх
Offset Y		0	рx
Blur radius		0	рх
Spread radius		0	рх
Color			Z

Background, Border



Animation



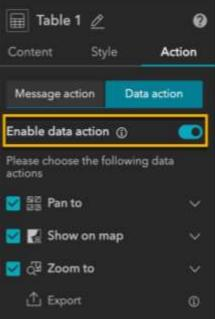


Widget Action

- Widgets communicate with each other
- Data actions are opt-in
- Message actions are automatic

		••• 88
BoroughID 👙 …	Export to JSON	Export all 🔷 🔸
BX	Export to CSV	▲ Export selected >
MN	Export to GeoJSON	Que Zoom to
MN	LP-01635	월월 Pan to Show on map
MN	LP-01746	barciay-vesey build
MN	LP-01096	IRT Subway System

Data action



Message action

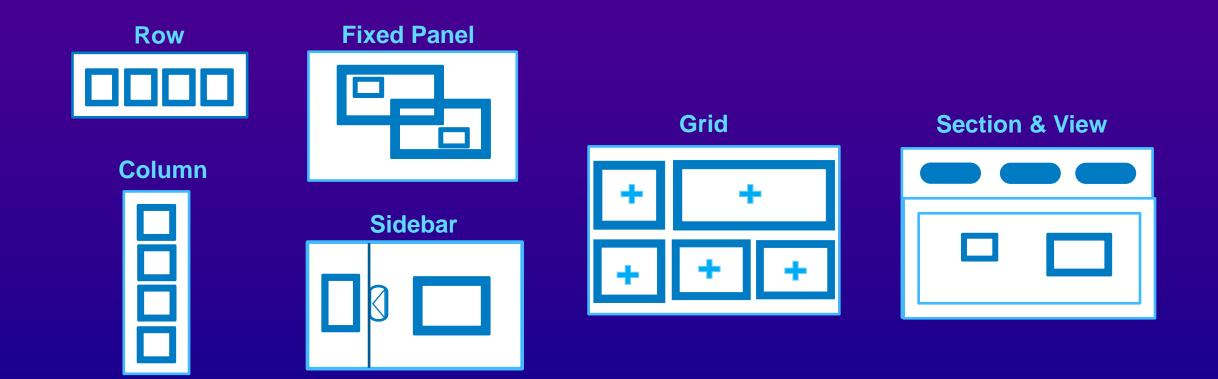
🗊 Map 2	<u>0</u>	Ø
Content	Style	Action
Message act	ion	Data action
A	dd a trig	ger
Extent Cha	nges	×
Map 1 Zoom to		
+ Add actio	n	

Message Action

- A trigger broadcasts a message
- Targets listen to the message
- Actions by targets

Trigger	Target	Action
Extent Changes from Map 1	Map 2	Zoom to the same extent as Map 1
	Framework (data)	Filter Data Records For example, List 1 displays only features within the current map extent





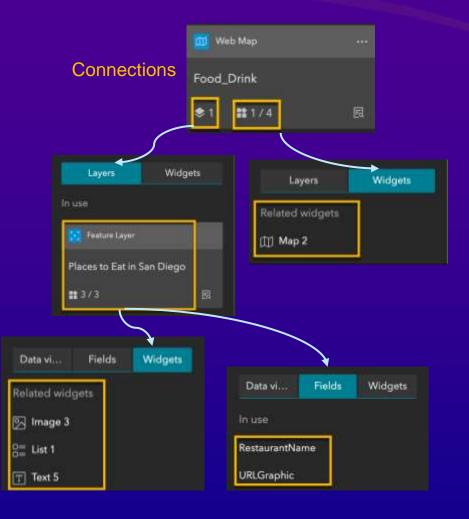
Data Source

Building block

Data Source

- Manage and share data at the app (framework) level
 - Hosted feature layers
 - Feature & map services
 - Feature collections
 - Scene layers

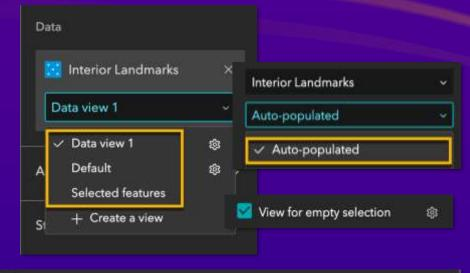
• Show connections between Map, Layer, Field, Widget



Data Source Views

Default view

- Selected features' view
 - Use View for empty selection to choose the default feature
- Auto-populated view
- Data view



Filter	Sort	Records	Distribute	GlobalID	wolnite	In Placas	Notice	ORJECTIO	phy
			Public	51146479		Yes	Park provi		
	14	1 + ×	Public	7177d821		Yes	Park provi		
	+ Add a sort field		Public	769c412b		Yes	Park provi		
			Public	66cod7cc		Yes,	Park provi	4	
			Public	600±80±2-		Yee	Park provi	5	
			Nalie	5083544		Yes :	Park provi	6	
			Public.	41fe19aa		Yes	Park provi		
	Data vi	Fie	lde II	Widgets	. 1	Yes	Park provi		
	Data vi	rie	as	widges		Yes	Park provi	Ŷ	
						Yes	Boat Ramp	10	
	+ Create	e a view				Ves.	Bost Ramp	310	
	10.1					Yes	Restroom	12	
						Yes	Restroom	13	
	Data view	11		1	ĝi -	10 A.	Bearly Area	140	

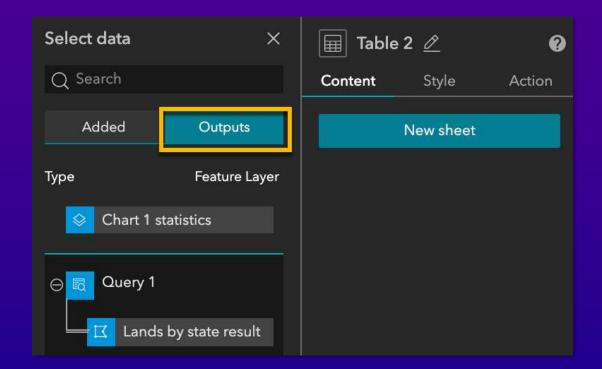
Output Data Source

Generated by widgets at runtime

Chart, Query, Directions, Elevation Profile

Other widget's data source

such as Table and Text



Dynamic Content

• Dynamically display attribute values, statistics or expressions

- In Image, Text, Button, List, Card, and Embed
- Must connect to data

	Dynamic content $ imes$	Dynamic content 🛛 🗙
	Attribute Statistics Expression	Attribute Statistics Expression
	Data	
	Interior Landmarks layer item 🛛 🗸	Expression 1 Insert
<u> </u>	Auto-populated ~	"Expression demo" + {LM_NAME}
LM_NAME}	tent Q Search	+ SUM({LOT})
		Fields Functions

Theme Building block

Theme

- Defines color and font
- Customized options
 - Color
 - Font style
 - Font size



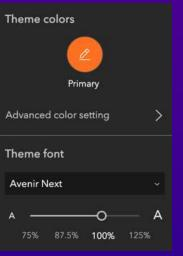
Vivid

VIVI

Ink

Mysterious

Shared



Av	enir Next	
~	Avenir Next	
	Calibri	
	PmingLiu	
	Impact	
	Georgia	
	Arial	
	Times New Roman	
	SimHei	
	Microsoft YaHei	

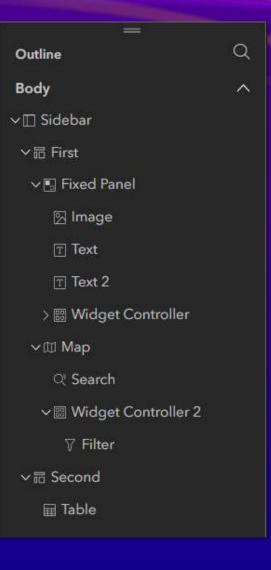
•	Ģ	••	,) >
	П			
	н	н		ł
	ы	ш		

Page, Window, Screen Group Building block

Page

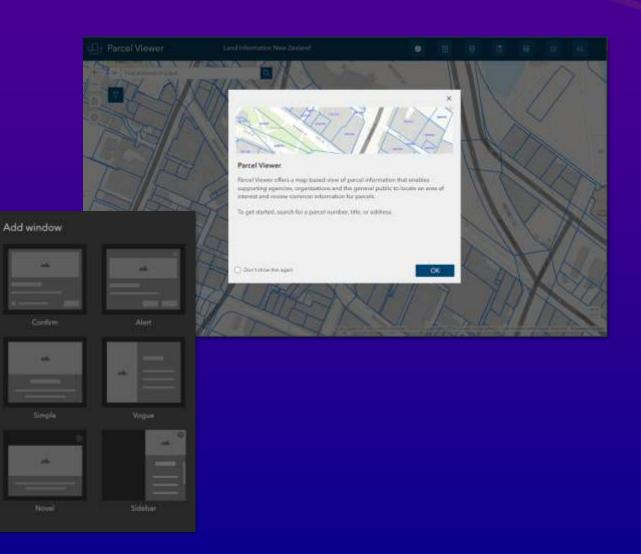
- Header, Footer, Open with window
- Outline helps navigate widgets on the page
- Page templates

Page Window	E ×
Add page	
Fullscreen app	Scrolling page
Blank fullscreen	. Foldable



Window

- Display Splash screens or information
- Fixed mode
 - shown in a fixed position like a splash screen
- Anchored mode
 - shown around the widget that triggers it
- Window templates



Screen Group

A special layout with multiple scrolling screens

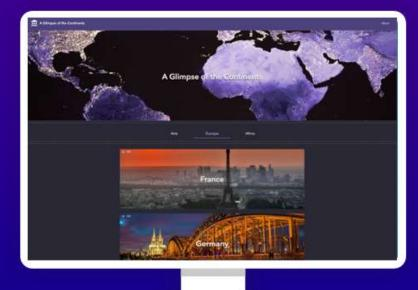
Engaging Experience





Mobile Optimization

• Configure apps on Mobile, Tablet, and Desktop differently with one URL

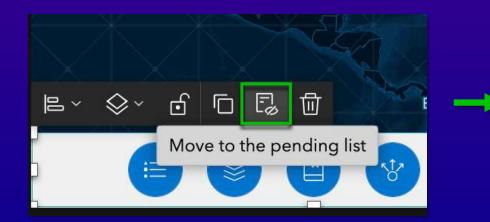


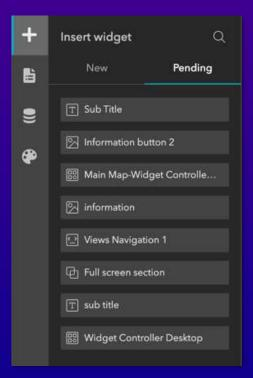




Keys for Mobile Optimization

- Auto vs Custom mode
- Changing position, size, and style of widgets won't affect other screen sizes
- Changing content of widgets or removing widgets affects other screen sizes
 - Move to the pending list





Integration with ArcGIS Apps

- Survey widget (ArcGIS Survey123)
- Business Analyst widget
- Floor Filter widget (ArcGIS Indoors)
- App URL parameter (ArcGIS Dashboards)



Publish Apps

Publish Apps

O : Publish

Draft Published Unpublished changes

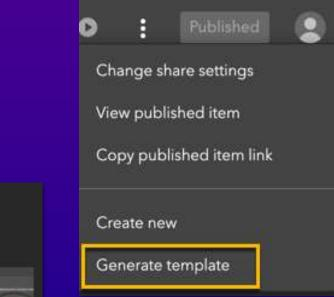


Generate templates

Create your own starters for reuse and branding
 Chara with athere

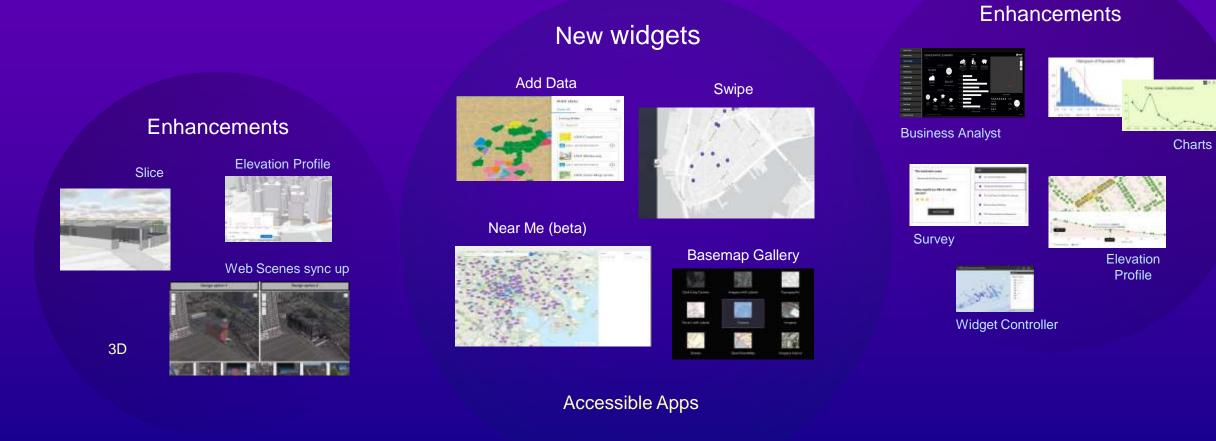
Share with others

Select a template to st	art				
Default My templates	My favorites My g	proups My organization	ArcGIS Online	ring Atlas	
				· · · ·	
	the state			- M	
Plant Protectors	Wildfire Incider	nts in North United S	itates Infographic C	Interesting Facts	about Sho
Create	Create	Create	Ø	Create	Ø



What's New & Roadmap

New in 2023



Roadmap

Q4 2023

- Analysis widget
 (Geoprocessing & Analysis)
- Extent Navigate tool
- Related table editing

Q1 2024

- Select widget
- App URL parameters
- Mobile-first design

Q2 2024

- Group Filter
- Image Measurement widget
- Reporting
- Batch attribute editing

Experience Builder Gallery https://doc.arcgis.com/en/experience-builder/gallery/



Silverwood Park Natural History Tour

Take a virtual Natural History tour through Silverwood Park in St. Anthony, MN. This narrated tour explores the park's wildlife, topography, and history.



Find a Collaborative

Discovery tool for the Collaborative Conservation Mapping Project to inventory and map collaborative groups working on conservation and resource management in the Southwest and Rocky Mountain regions.



Indicators of Planet Earth

This user friendly portal/gateway is bundled with multi Earth observations in which the visualizations are categorized in form of Earth Indicators, Natural Hazards, Environmental Threats, Ecosystem Health and Monitoring Climate.



Southeast AK Herring Surveys 2021

Alaska Department of Fish and Game (ADF&G) assesses the abundance of herring stocks annually using a variety of methods including aerial surveys.




Tucson's Climate Action Survey Results

This application displays the results of the Tucson's Climate Action survey in both spatial and graphical forms, pushing the limits of Experience Builder's capabilities.



CDC Places

This application provides an interactive map for model-based chronic disease related estimates at county, place, census tract, and ZIP Code Tabulation Area (ZCTA) levels.



City of Boston Property Audit

This application is to visualize the inventory of all City-owned property in Boston, as well as identify all vacant or underutilized property.



Is My River Fit to Play in?

The Rivers Trust has released this interactive map which aims to help shed the light on the reality of sewage pollution and allow river users to weigh up the risks before taking to the water.



Experience Builder Blog Search ArcGIS Blogs (esri.com)

Support & Ser	ices Stories About	Q	8
ArcGIS Blog	Overview	Topics 👻	
Search AreGIS Blog			
Experience Builder a			
♀ Use # to search tags and © for authors			
T FILTER BY			
Product • Category	Date range Clear filters		
Displaying 60 results			
	New high-performance synchronized maps in ArcGIS Experience Builder		
	By Thomas Coughlin ArcGIS Experience Builder August 22, 2023		
	The June 2023 update brings major performance enhancements to the Map widget. Available now in ArcGIS Online and the developer edition.		
	Continue reading		

Helpful Resources on Esri Community

Home All Communities Products ArcGIS Experience Builder ArtGIS Experience Builder Halpful resources to get you started	Options I		
Helpful resources to get you started			
● 3820 ● 0 05-01-3020-05-44 PM			
Helpful resources to get you started %	Version history		
This document provides a lat of product resources created by the Experience Builder seam. We are constantly adding new content so please check our <u>Tencences care</u> for updates.	Last update: 05-09-2023 01:07 PM		
The fist below is current as of March 2023 and contant will be updated when new resources are available.	Updated by: Eval/oyarEat (set)		
Help Documentation Site	C		
The detailed context of the ActOS Excerned Robbs documentation website is a must liek to. You can also see ArtOS Dramping documentation by switching to enterprise versions.	Contributors		
Activi Deservera Bulder Det Vested	2 + Janes		
 <u>Build Acce</u> - Describes how to add and memogr pages, choose a theme, select data, etc. <u>Configure Modum</u> - Experience Builder includes many out of the how widgets with settings you can configure and coatemose to take the app to your audience. 	Contractor		
 Exclusively Metry for (Heb Applicide and Extension Solds) - This documentation will be updated at each release and provides information for your migration strategy. 			
For the help documentation on the <u>developer addison</u> explane the <u>http://iciti.forumence.huiden/Suide</u> that covers all appents of ArcOIS Expanses Builder and includes <u>tainening</u>			
 Contra a marter widget 			



Helpful resources to get you started - Esri Community

It's great to be back at NY State GeoCon! See you all at Fall NEARC in New Haven, CT?



Mark Scott, SE, Local Gov Team, mscott@esri.com

It's great to be back at NY State GeoCon! See you all at Fall NEARC in New Haven, CT?



Mark Scott, SE, Local Gov Team, mscott@esri.com

